
APPENDIX "F" – SITE LOCATION PICTURES


Picture #1: British Columbia Road and Lake Shore Boulevard (facing east)




Picture #2: British Columbia Road and Saskatchewan Road (facing south)




Picture #3: British Columbia Road and Yukon Place (crosswalks)




Picture #4: British Columbia Road (facing west)



Picture #5: Canada Boulevard (facing south)




Picture #6: Manitoba Drive and Canada Boulevard (facing west)




Picture #7: Manitoba Drive and Saskatchewan Road (facing east)




Picture #8: Parking Lot #852W (accessible parking spaces)



Picture #9: Parking Lot #853 (accessible parking spaces)



Picture #10: Parking Lot #855 (accessible parking spaces)



Picture #11: Parking Lot #856 (cross hatching lines)

